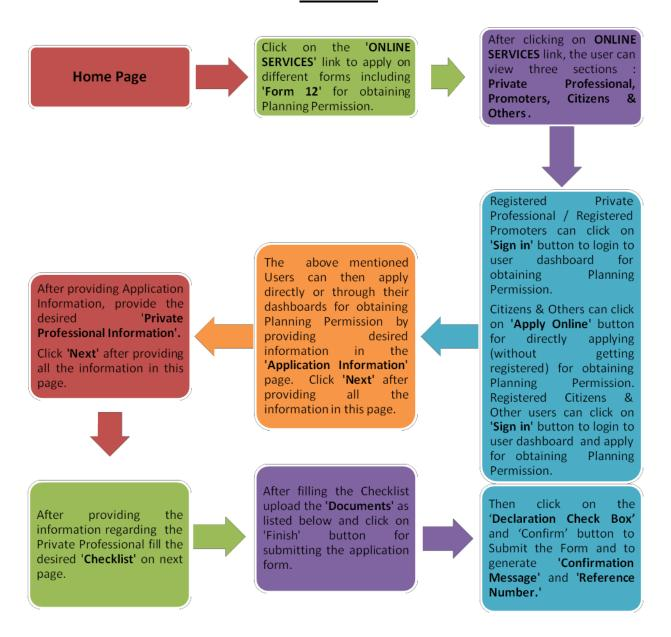
<u>Procedure and Guidelines for obtaining 'Planning Permission' on 'Form 12'</u>

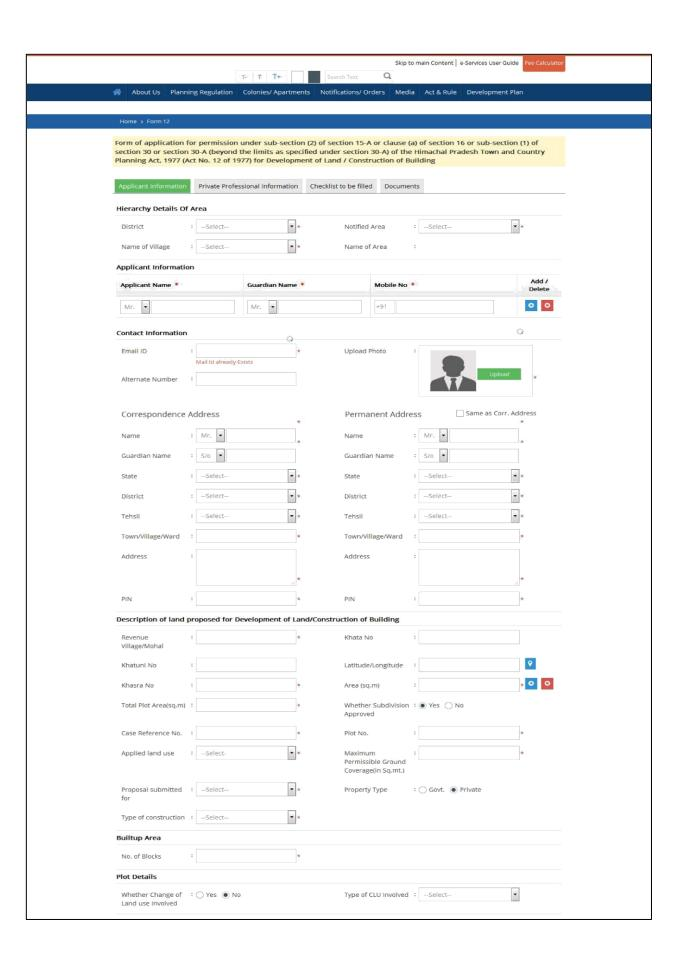


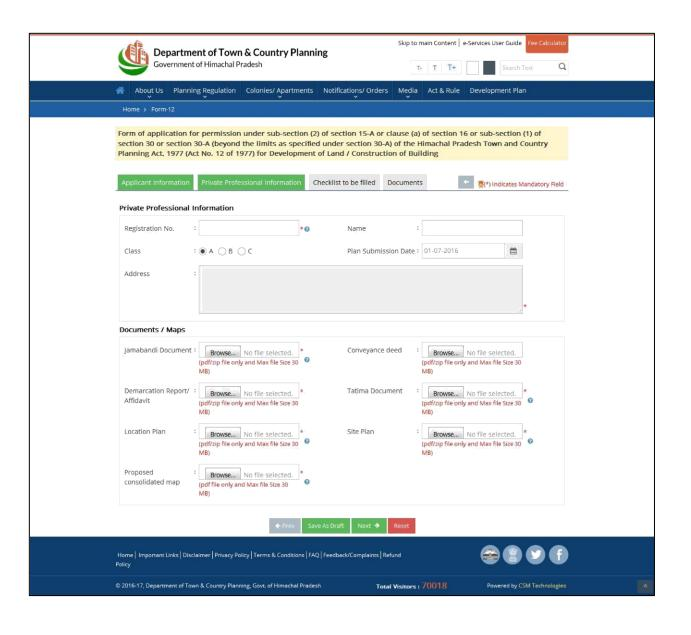
* **Note**- The screenshots for the above mentioned procedure and list of documents required are given below.

The detailed information regarding this process and other online processes is given in the 'e-Services User Guide' and is uploaded on the 'TCP Web Portal'.

<u>List of Documents required to be submitted for obtaining 'Planning Permission' on 'Form 12'</u>

- 1. Application on 'Form -12' of the Himachal Pradesh Town & Country Planning Rules, 2014 duly signed by the Owner and Registered Professional.
- 2. **Structural Stability Certificate** issued by a Registered Civil Engineer.
- 3. Latest Revenue Documents i.e. Tatima, Jamabandi (not more than 6 months old) and Demarcation Report.
- 4. NOC from HPPWD along with Site Plan, if required.
- 5. NOC from HPSEB for HT/LT Line, if required.
- 6. NOC from the Forest Department, if required.
- 7. Water /Electricity availability certificate from concerned Department, if required.
- 8. NOC from Fire Department, if required.
- 9. NOC from Tourism Department for establishment of unit, if required.
- 10. Photographs of Site under reference.
- 11. Two Sets of Drawing of proposed project duly signed by the Owner and Registered Professional.





cip to main Content	e-Services User Guide	Fee Calculator	
T- T T+	Search T	ext Q	

About Us Planning Regulation Colonies/ Apartments Notifications/ Orders Media Act & Rule Development Plan

Form of application for permission under sub-section (2) of section 15-A or clause (a) of section 16 or sub-section (1) of section 30 or section 30-A (beyond the limits as specified under section 30-A) of the Himachal Pradesh Town and Country Planning Act, 1977 (Act No. 12 of 1977) for Development of Land / Construction of Building

Applicant Information Private Professional Information Checklist to be filled Documents

Checklist to be filled

SI#	Description	As per regulations	As proposed	Remarks	Relaxation
1	Type of Area	Non-Core Other	○ Non-Core ● Other	it.	
2	Total Plot Area (in sq.mt.)	150 (Minimum)	500	lt.	
3	Ownership & Revenue documents Lanu-use	Required	Submitted Not Submitted Residential	th.	
5	F.A.R.	1.75	0.60	it.	
6	Built up area (in sq.mt.)	875	300.00		
7	wheather Construction abuts with N.H Set Backs (Meter) Yes No				
	Front	2 (Minimum)			
	Rear	1.5 (Minimum)		lt.	
	Left Side	1.5 (Minimum)			
	Right Side	1.5 (Minimum)			
8	Number of story's	NA		.11	
9	Road/path existing at site				
	Existing at site	3 meter (Minimum)			
	Shown in Tatima	Required	Submitted Not Submitted	.11	
10	Parking provision	Mandatory if Feasible		, rf	
11	Whether any HT/LT Line, crossing over the proposed land • Yes No	(Upload NOC from HPSEB)	Browse No file selecte (pdf/zip file only and Max file Size 30 MB)	di	
12	Whether proposed site is located nearby ASI Protected monument O Yes No	(Upload NOC from the competent authority)	Browse No file selecte (pdf/zip file only and Max file Size 30 MB)	fit.	
13	Whether proposed Plan is located nearby HFL • Yes No	(Upload NOC from the competent authority)	Browse No file selecte (pdf/zip file only and Max file Size 30 MB)	li.	
14	Whether trees are standing on plot	Nil			
	No. of trees	2 (Minimum)		.tl	

	Distance of tree from proposed development if not to be cut (Meter) Whether Permission of Competent	(Upload NOC from Forest Department)	Browse No file selecte (pdf/zip file only and Max file Size 30 MB)		
	authority for cutting of trees Whether plot is Abutting to	5 (Minimum)			
	Forest Boundary • Yes No Distance from Forest Boundary	•			
15	(Meter) Whether plot is Directly abutting				
,-	with National Highway/State Highway/Bye-pass/Other H.P. Public Department Schedule road Yes No	(Upload NOC from the competent authority along with Site plan)	Browse No file selecte (pdf/zip file only and Max file Size 30 MB)	di	
16	Whether proposed plot is abutting to natural drainage	5 (Minimum)		.11	
	Yes No Distance from Nullah (Meter)	10 (Minimum)			
	Distance from Khud/HFL of River				
	(Meter)				
17	Whether any Pipeline/Sewerage line crossing or passing through the plot Yes No	(Upload NOC from the competent authority)	Browse No file selecte (pdf/zip file only and Max file Size 30 MB)	,di	
18	Provision of Solar Passive Building	Mandatory		lbr.	
19	Provision of barrier free access for persons with disability	Mandatory in case of public and semi-public			
20	Whether the Proposed Plan is above the road level on Valley	View			
	Side. • Yes O No		·	ļt.	
21	Whether proposed Plan is located in Sinking and Sliding area • Yes No		Browse No file selecte (pdf/zip file only and Max file Size 30 MB)	.41	
22	Rain water harvesting tank provision	Required @ 20 ltr per roof top area		lt.	
23	Structural Stability Certificate	Required	Browse No file selecte (pdf/zip file only and Max file Size 10 MB)	ıdı	
24	Number of Dwelling Units	8 Maximum if not for sale purpose		á	
25	General requirements				
	Slope of land(Degree)	45 (Maximum)			
	Height of parking floor(Meter)	3.50		.12	
	Height of slopping roof(Meter)	2.50 (Maximum)			
	Height of floor(Meter)	3.50 (Maximum)			
	Height of building(Meter)	21 (Maximum)			
	Maximum hill cut(Meter)	3.50	,		
	Distance between two blocks(Meter)	5 (Maximum)			
	Plinth height(Meter)	3 (Maximum)			
	Height of Service floor(Meter)	NA			
	Equivalent car Space	18 Sq. m.			
	Buildable width	5 (Minimum)			
26	Photograph's of site	Required	Browse No file selecte		





